Interagency Remote Sensing Coordination Cell Office of Intelligence and Analysis





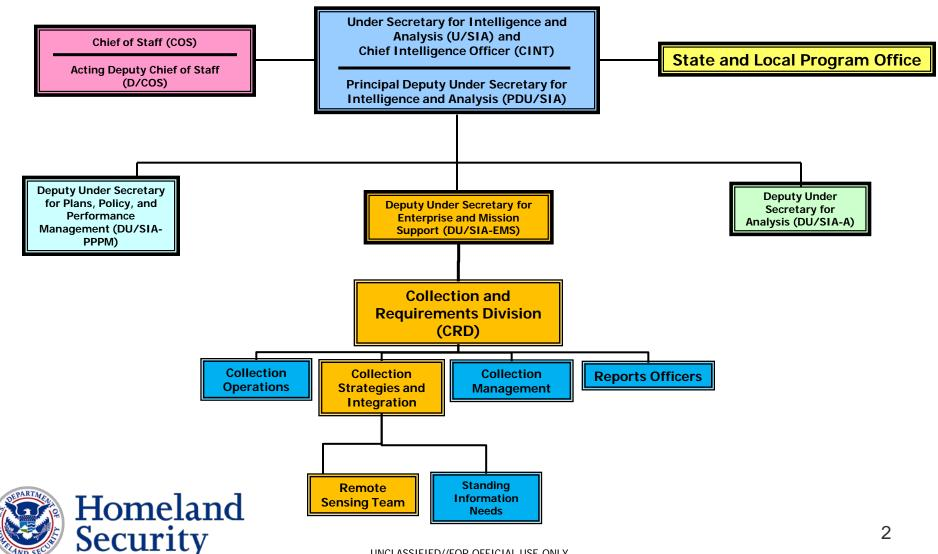
(U) Purpose

► Provide an overview of the organization, operations, and procedures of the Interagency Remote Sensing Coordination Cell (IRSCC)





(U) Office of Intelligence and Analysis (I&A) Organization Chart



(U) Interagency Remote Sensing Coordination Cell (IRSCC)

- ► (U) Coordinate, synchronize, collaborate, and track remote sensing data acquisition activities and capabilities
- ► (U) Ensure information needs of first responders, state emergency managers, and Federal are established and addressed;
- ► (U) Establish an environment to facilitate awareness and share remote sensing data; and
- ► (U) Improve the governance of Federal remote sensing operations by minimizing duplication of effort, unnecessary tasking, and by reducing operational costs



(U) The IRSCC operational activities:

- ▶ (U) Hurricanes: 2008 Gustav, Hannah, and Ike; 2010 Earl
- ▶ (U) Fires: 2008 and 2009 California
- ▶ (U) Floods: 2008, 2009, 2010, 2011 Midwest and Southeast flooding and severe weather
- ▶ (U) Earthquakes: Haiti 2010, Japan 2011
- ▶ (U) Tsunami: American Samoa 2009, HI and West Coast 2011
- ▶ (U) National Special Security Events: 2009 Presidential Inauguration, 2010 Nuclear Security Summit, 2010 State of the Union Address, 2011 Superbowl, 2011 State of the Union Address
- ▶ (U) Spills of National Significance: Deepwater Horizon 2010



(U) IRSCC Members

- ► (U) Agencies with homeland security authorities
- ► (U) Agencies with tasking and collection authorities
- ► (U) Agencies with collection management resources and authorities
- ► (U) Agencies that own airborne and spacebased platforms and sensors
- ► (U) Agencies with data storage facilities
- ► (U) Agencies that provide Geospatial Information System (GIS) and imagery analysis resources
- ► (U) Agencies with dissemination capabilities

Office of Operations Coordination and Planning
Office Intelligence & Analysis
Customs & Border Protection
U.S. Coast Guard
Geospatial Management Office
National Protection and Program Directorate
U.S. Geological Survey
National Aeronautics & Space Administration
U.S. Department of Agriculture
National Oceanic & Atmospheric Administration
Environmental Protection Agency
U.S. Northern Command
National Guard Bureau

Federal Emergency Management Agency

Agencies in italics = DHS agencies

National Geospatial-Intelligence Agency

U.S. Army Corps of Engineers

National Reconnaissance Office

Civil Air Patrol



(U) Authorities, Policy, and Doctrine

- Homeland Security Act 2002 (U)
- ▶ Homeland Security Presidential Directive 5 (U)
- Homeland Security Presidential Directive 7 (U)
- ► Executive Order 12333 (U)
- ▶ Intelligence, Surveillance, and Reconnaissance Executive Agent Memorandum (U)
- National Response Framework (U)
- National Incident Management System (NIMS) (U)
- National Integrated Planning System (U)
- ▶ IRSCC Charter, Concept of Operations, and Standard Operating Procedures (U//FOUO)
- ▶ Joint Publication 2-0, Joint Intelligence (U)
- Chairman Joint Chiefs of Staff Manual 3314.01, Intelligence Planning (U//FOUO)
- ▶ Air Force Instruction 13-1AOC, Operational Procedures—Air and Space Operations Center, Intelligence, Surveillance, and Reconnaissance Division (U)
- US Central Command, Joint Collection Management Board Concept of Operations (S)



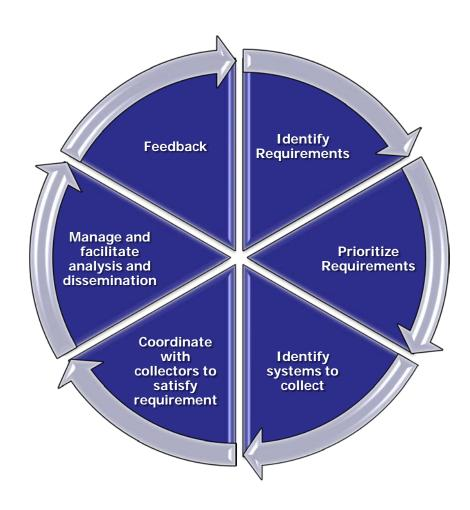
(U) Key Principles for IRSCC Operations

- ▶ (U) No single department or agency has the ability to collect and analyze information for every type of event
 - (U) IRSCC operations are about taking disparate capabilities and authorities and integrating them to achieve a common purpose
- ▶ (U) No single department or agency has the sole authority to execute
 - (U) All of the IRSCC members have authorities specified in law the IRSCC leverages their authorities
- ▶ (U) The command structure varies by event
 - (U) FEMA employs a Joint Field Office in response and recovery operations
 - (U) U.S. Coast Guard employs a Unified Area Command
- ▶ (U) Event-specific lead agency
 - (U) Varies on law, policy, and emergency support function



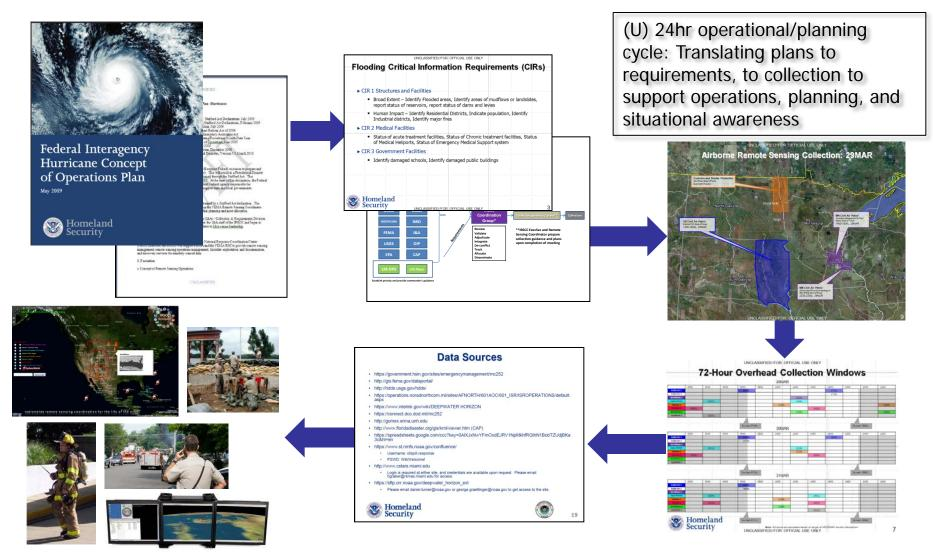
(U) IRSCC Collection Management

- ▶ (U) Collection requirements management
 - (U) Defining systems to employ to collect information required
- ▶ (U) Collection operations management
 - (U) Collecting, or satisfying, information required
- ► (U) Processing, Exploitation, and Dissemination (PED) management
 - (U) Defining the systems and architectures to down-link collected information
 - (U) Facilitating analysis of information collected
 - (U) Defining and ensuring how information is disseminated





(U) IRSCC Operations

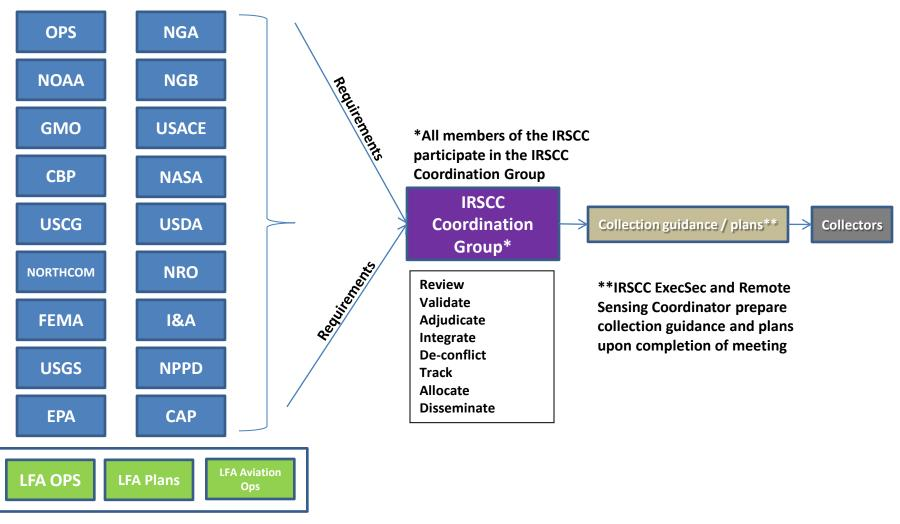


(U) IRSCC Operations (cont'd)

- ▶ (U) Remote Sensing Operational Plans
 - (U) Documents IRSCC members responsibility to execute collection operations
 - (U) Documents standard procedures for accessing collection
 - (U) Provides guidance for submitting Requests for Information
- ▶ (U) Situational Awareness Briefings
 - (U) Strategic view of active collection resources
 - (U) Enables information sharing at the unclassified level
 - (U) Identifies collection plans
- ▶ (U) On-Site and Headquarters support
 - (U) Forward deployed liaisons
 - (U) Remote Sensing Operations (collection management, RFI management, remote sensing advice)
 - (U) Processing, Exploitation, and Dissemination (PED) Management Support

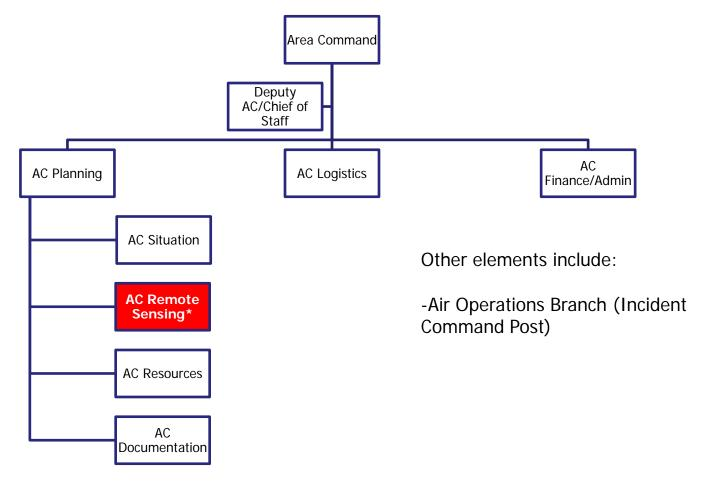


(U//FOUO) IRSCC Coordination Group



Establish priority and provide commander's guidance

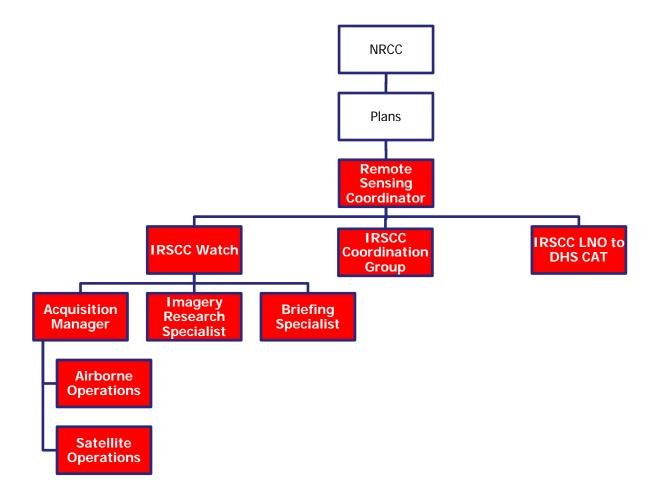
(U) Incident Command System



*Based on Deepwater Horizon Oil Spill



(U) When in support of FEMA...





tome | Collaboration/Connect | Current Operations | Geospace | Plans | Request for Information | Executive Committee | Virtual Situation Room

Interagency Remote Sensing Coordination Cell

Announcements	▼ 🌣 ×
Open source reports added to GeoSpace !NEW by Byron Cody	6/20/2011 9:42 AM
DHS Open Source Enterprise, DHS FEMA National Operations Center desk, and DHS National Operations Center desk, and DHS National Operations of State of Section 1997 (Section 1997).	

interest, HSIN IRSCC users...

merest, note trace users				
M Add new announcement				
Doc	uments of Interest	*		
	Name	Modified By		
3	IRSCC Contacts	Byren Cody		
	Joplin Missouri Tornado	Matthew Long		
	National Level Exercise 2011	Matthew Long		
	2011 SE Region Severe Weather	Matthew Long		
	Lower Midwest Flooding Spring 2011	Byren Cedy		
	DHS Daily Open Source Infrastructure Report	Matthew Long		
	FEMA Daily Operations Brief	Matthew Long		
	FEMA National Situation Reports	Matthew Long		
	Daily Situation Brief	Byron Cody		
	Spring 2011 Northern Plains Flooding	Byron Cody		
	Google Earth Keyhole Markup Files	Byron Cody		
	Oil Spills	Mark Lauver1		
	March 2011 Japan Earthquake and Related Events	Byron Cody		

■ Add new document

 All 	Partners	Access	Network
C3 111	L. MILCHARD S	m	THE CALCAL

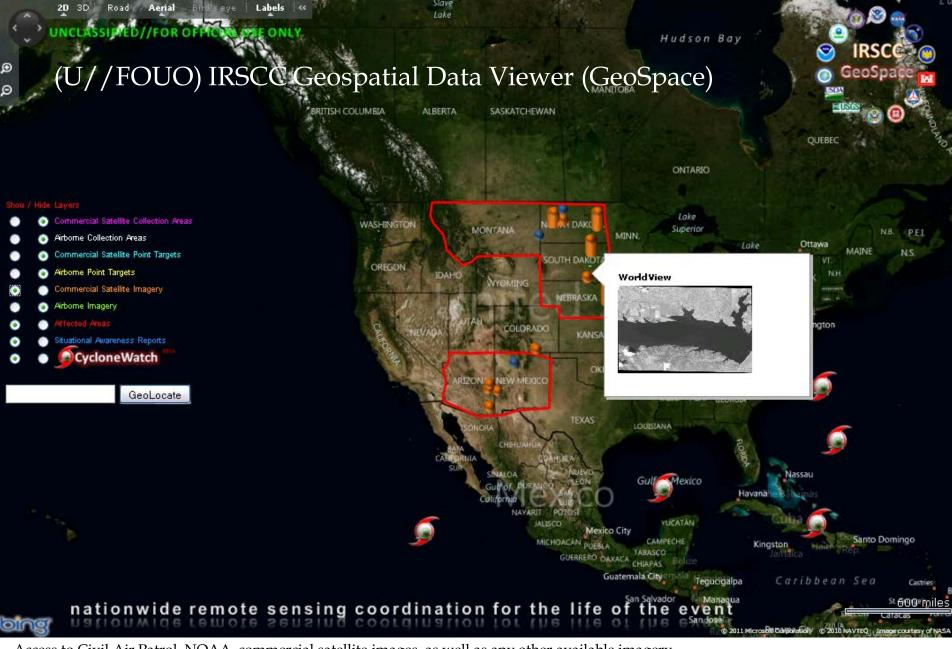
- UN-SPIDER Knewledge Portal
- GeoEye EyeQ

Links

- National Weather Service Pacific Tsunami Warning Center
- National Geospatial-Intelligence Agency Web-based Access and Retrieval Portal (WARP)
- United States Geological Survey Hazards Data Distribution Service
- **GEOINT** Online

https://government.hsin.gov/sites/EmergencyManagement/IRSCC/default.aspx

To request access send an email to: IRSCC-ExecSec@hq.dhs.gov



- Access to Civil Air Patrol, NOAA, commercial satellite images, as well as any other available imagery
- Collection areas, areas/points of interest, open source situational awareness reports
- Updated daily or when new imagery becomes available; accessible to anyone with a HSIN IRSCC account

Sample Imagery - Morganza Spillway, LA



Sample Imagery - Burlington Dam, NDs







Homeland Security